BCIT Marine Campus (BMC)

265 W Esplanade, North Vancouver, British Columbia V7M 1A5

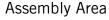
BCIT

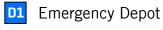


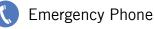
Inlet











) Bus Stop

bike Locker

💿 Bike Rack

Accessible Parking

Student and Staff Parking Entrance

- Visitor Parking
- Main Entrance

Railroad
Landscape Area
Road
Work Yard

Elevated Pedestrian Walkway

- Building Footprint
- Property Line

Created by BCIT Campus Planning and Facilities on 2023-04-20

For more info: campus_maps@bcit.ca

This information has been assembled on Campus Planning and Facilities' Geographic Information System (GIS). Data provided herein is derived from a number of sources with varying levels of accuracy. BCIT makes no guarantee or warranties whatsoever, either expressed or implied, with respect to the accuracy or quality of information, content, or materials, and disclaims all responsibilities for the accuracy or completeness of information contained herein. Map data is also owned by BCIT and limited to approved use only. BCIT Campus Planning and Facilities permission is required for sharing or use of this information.

0 25 50 Spatial Reference Name: NAD 1983 UTM Zone 10N